## Plaintiffs Sara Hippert et al.

Argument in Opposition to Intervenors' Proposed Redistricting Plans

# Redistricting Plans Must Be Objective and Follow the Panel's Criteria

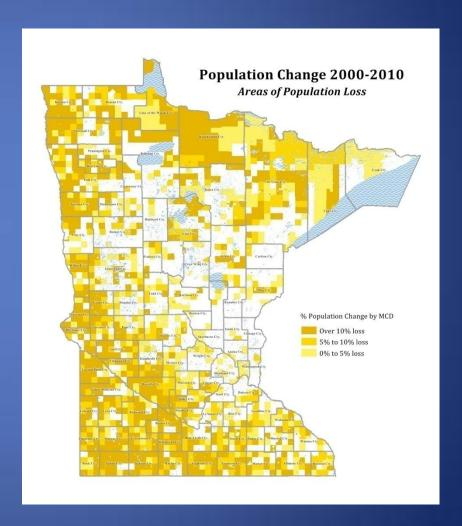
 Plaintiffs' plans follow the Panel's criteria and represent a more objective, principled approach to redistricting.

• Intervenors' plans are *ad hoc* and do not follow the Panel's criteria.

## **Congressional Plans**

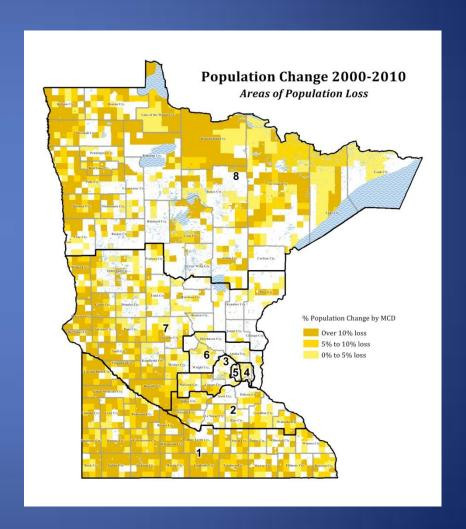
## Minnesota's Population

- Requires a 3-3-2 configuration
- Population losses in outstate areas require significant changes
- The Hippert plan addresses the state's changing population



## Minnesota's Population

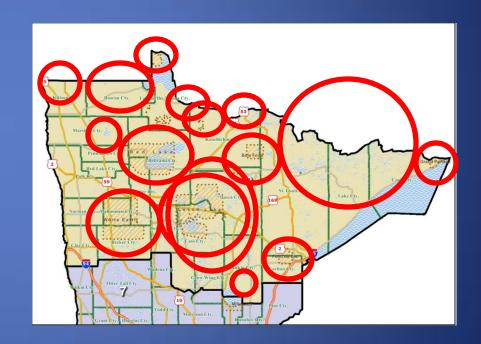
- Requires a 3-3-2 configuration
- Population losses in outstate areas require significant changes
- The Hippert plan addresses the state's changing population



# Plaintiffs' 8<sup>th</sup> District Better Protects Northern Minnesota

#### **Hippert 8th District**

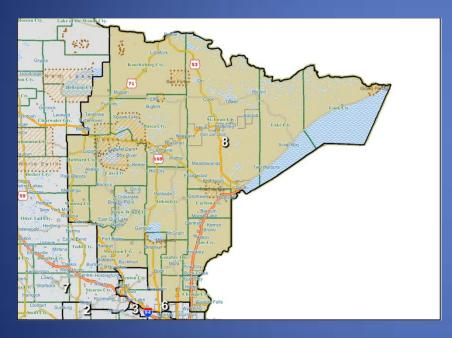
- Plaintiffs' 8<sup>th</sup> district preserves communities of interest created by:
  - Tribal Lands
  - Federal Lands
  - International Border
- Plaintiffs' 8<sup>th</sup> district preserves the unique "Up North" character of the region



## Intervenors' 8<sup>th</sup> Districts Do Not Address These Interests

**Britton 8th District** 

Martin 8<sup>th</sup> District





- Both districts divide tribal areas in Northern Minnesota
- Both districts divide federal lands in Northern Minnesota
- Both districts divide the communities of interest created by the Canadian border

## The Britton 8<sup>th</sup> District

#### **Britton 8th District**

 The Britton 8<sup>th</sup> district combines far northern Minnesota with Isanti and Chisago counties in the 11county metro area



## The Martin 8<sup>th</sup> District

#### Martin 8<sup>th</sup> District

 The Martin 8<sup>th</sup> district combines St. Cloud and Duluth in a single district



## Intervenors Propose Similar, Unworkable 7<sup>th</sup> Districts

**Martin Proposed 7<sup>th</sup> District** 

**Britton Proposed 7th District** 

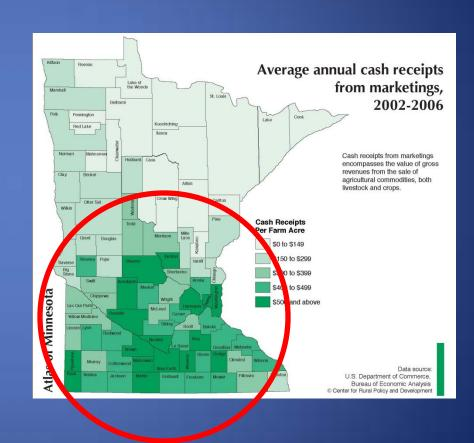




# Agricultural Interests Are Not Focused Only in the Western Part of the State

 Similar agricultural interests are predominantly located in Central and Southern Minnesota

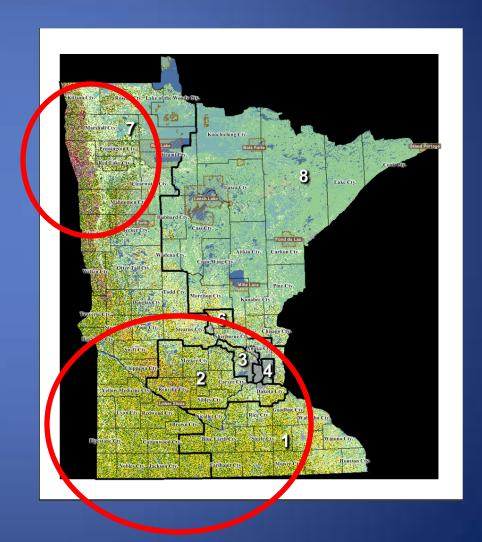
 Intervenors' Plans needlessly divide these communities



# The Agriculture in Northwest MN is Different than Southwest MN

 The agriculture in northwestern Minnesota is primarily sugar beets

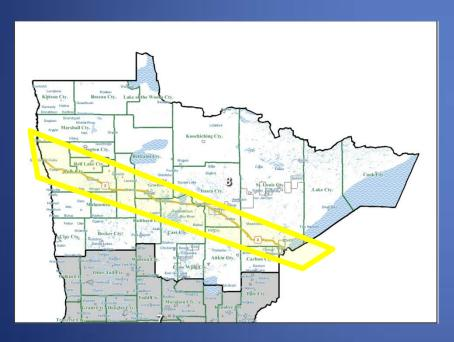
 The agriculture in southern Minnesota is primarily corn and soy beans

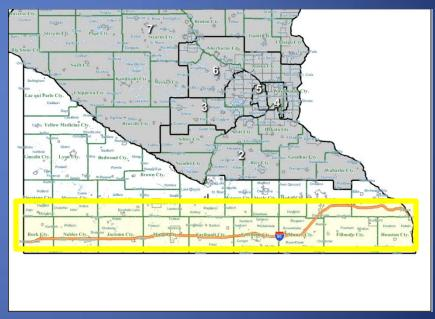


## A North-South 7<sup>th</sup> District Is Not Well Connected Like Plaintiffs' Districts

Plaintiffs' 8<sup>th</sup> District Features
Highway 2

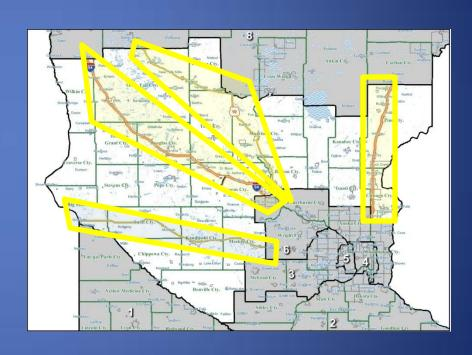
Plaintiffs' 1<sup>st</sup> District Features Interstate 90





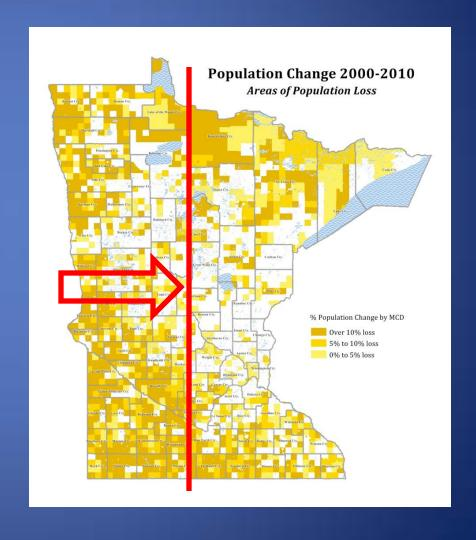
# A North-South 7<sup>th</sup> District Is Not Well Connected Like Plaintiffs' Districts

 Plaintiffs' 7<sup>th</sup> District is connected by Interstate 35, Interstate 94, Highway 10, and Highway 12



# Western Minnesota Is Losing Population Quickly

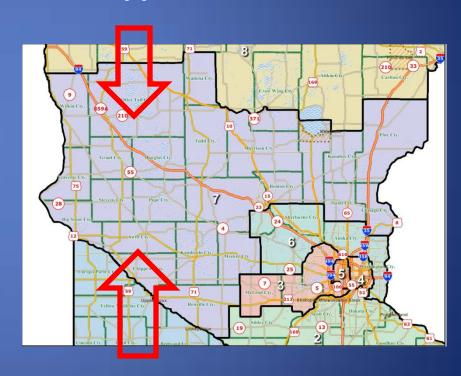
- Intervenors' Proposed
   North-South 7<sup>th</sup> District is
   rapidly losing population
   and these losses will
   continue
- A North-South 7<sup>th</sup> district will soon cover half of the state
- A North-South 7<sup>th</sup> district will eventually merge northwest and northeast Minnesota



# Plaintiffs' 7<sup>th</sup> District Better Protects Central Minnesota

- Plaintiffs' 7<sup>th</sup> district gives the developing region of central Minnesota its own voice
- Plaintiffs' 7<sup>th</sup> district protects agricultural communities of interest in the central area of the state
- Future population changes are more easily accommodated

#### **Hippert 7<sup>th</sup> District**



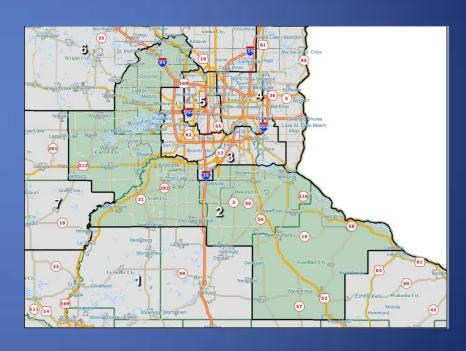
# Intervenors Rural Districts Lead To Odd Districts in the Metro

#### **Britton 2<sup>nd</sup> District**

# Frey Ct.) Sedan Erosa Stearm Cty. St. Color St

 Combines south metro counties with rural counties in West Central Minnesota

#### Martin 2<sup>nd</sup> District

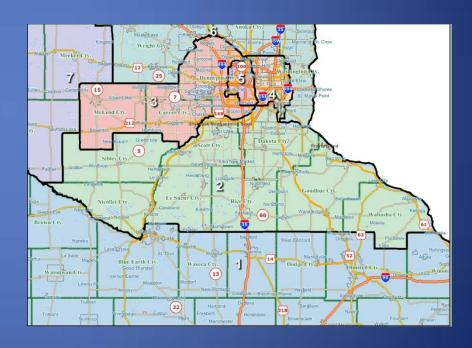


Combines the northwest metro area with Goodhue County

### Plaintiffs' 2<sup>nd</sup> District is More Sensible

#### **Hippert 2<sup>nd</sup> District**

- Plaintiffs' 2<sup>nd</sup> district is a logical "South of the River" district
- Plaintiffs' 2<sup>nd</sup> district is similar to the existing Zachman 2<sup>nd</sup> district
- Plaintiffs' 2<sup>nd</sup> district is more compact than the Intervenors' proposals



## Intervenors' Suburban Districts Are III-Conceived

#### **Britton 3rd District**

# Stanford Twp Stanford Twp Becker Twp Grock Twp Becker Twp Becker Twp Grock Twp Becker Twp Grock Twp Becker Twp Becker Twp Becker Twp Grock Twp Becker Twp

• The narrow, snake-like corridor in the northwest does not serve any legitimate interests

#### Martin 3<sup>rd</sup> District

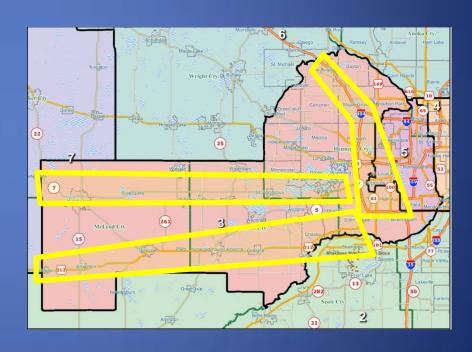


• Illogically combines areas in the west metro, like Plymouth, with areas in the southeast metro, like Cottage Grove

## Plaintiffs' 3<sup>rd</sup> District Is More Sensible

- Plaintiffs' 3<sup>rd</sup> district follows county borders and rivers
- Plaintiffs' 3<sup>rd</sup> district creates a more compact, logical district
- Well connected by Highways 7 and 212 and Interstate 494

#### **Hippert 3<sup>rd</sup> District**



## Intervenors' Suburban Districts Are III-Conceived

**Britton 6<sup>th</sup> District** 

Martin 6<sup>th</sup> District



• Including Fridley and Columbia Heights in the 6<sup>th</sup> district dilutes the minority population in the 5<sup>th</sup> district



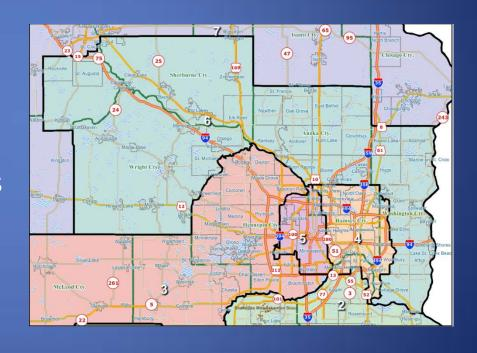
 Plays havoc with St. Cloud as a consequence of combining Ramsey and Washington counties in the 4<sup>th</sup> district

## Plaintiffs' 6th District is More Sensible

#### Plaintiffs' 6<sup>th</sup> district is similar to the current Zachman 6<sup>th</sup> district

 Plaintiffs' 6<sup>th</sup> district consists mostly of metro-area suburban and exurban counties

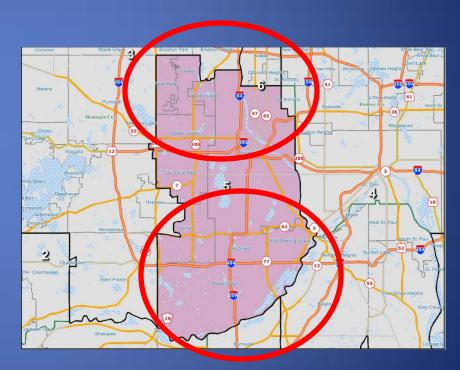
#### **Hippert 6<sup>th</sup> District**



# The Britton 5<sup>th</sup> District Dilutes Minority Representation

- The Britton plan is the only plan without a single minority opportunity district based on voting age population
- The Britton plan combines
   Minneapolis with
   Bloomington and Edina
   instead of more diverse and
   logical communities to the
   north of Minneapolis

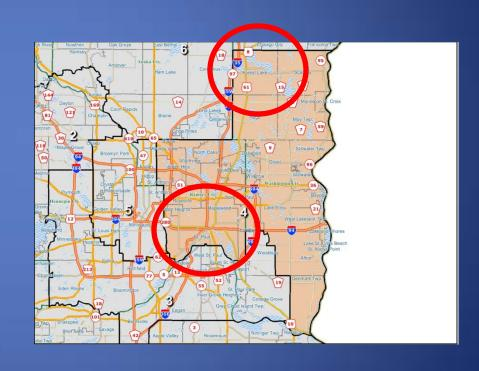
#### **Britton 5th District**



# The Martin 4<sup>th</sup> District Illogically Pairs Urban and Exurban Communities

#### Martin 4th District

- The Martin 4<sup>th</sup> district illogically combines St. Paul with third-ring suburbs and exurbs, like Forest Lake
- The Martin 4<sup>th</sup> District pairs the only two female Congresswomen from Minnesota



## Advantages of Plaintiffs' Congressional Plan

- Plaintiffs' plan addresses Minnesota's changing population today and in the future, particularly in rural Minnesota
- Plaintiffs' plan provides a true 3-3-2 configuration, giving full consideration to federal interests
- Plaintiffs' plan provides more compact,
   sensible districts, especially in the metro area

## Legislative Plans

## Legislative Plans Must Be Objective

 Redistricting plans must comply with the Panel's criteria.

 Legislative districts need to be based on rational, objective principles that the people of Minnesota will understand.

Only the Hippert plan accomplishes these objectives.

# The Intervenors Reject the Panel's Criteria

• The Martin Intervenors argue that "[c]ounty boundaries in the Twin Cities do not generally define metropolitan area communities . . . ."

• They further argue that "communities in the Twin Cities are often created because of shared circumstances, concerns, or neighborhoods rather than city or county boundaries . . . ."

# The Intervenors Reject the Panel's Criteria

 The Britton Intervenors argue that "Minnesotans do not [choose] to live just within political subdivisions."

 They also argue that "blind adherence to municipal boundaries is a rationale for 'packing'...."

# The Intervenors Reject the Panel's Criteria

• The Martin Intervenors' house redistricting plan splits 69% more minor civil divisions than Plaintiffs' plan.

• The Britton Intervenors' house redistricting plan splits  $\frac{120\%}{100\%}$  more minor civil divisions than Plaintiffs' plan.

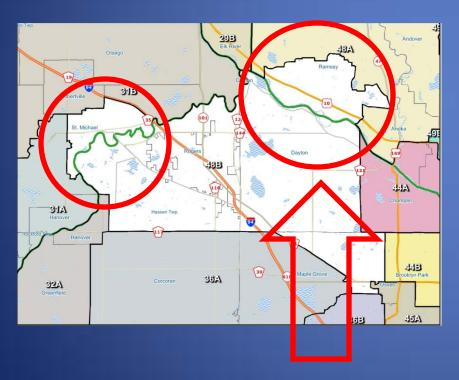
# What Are the Reasons for So Many Political Subdivision Splits?

# The Intervenors Do <u>Not</u> Preserve Communities of Interest.

For example...

Martin House District 48B

**Britton House District 41B** 





**NO BRIDGES** 

# The Intervenors Do <u>Not</u> Preserve Communities of Interest.

For example...

• The Martin Intervenors' house redistricting plan splits 50% more Minneapolis neighborhoods than Plaintiffs' plan.

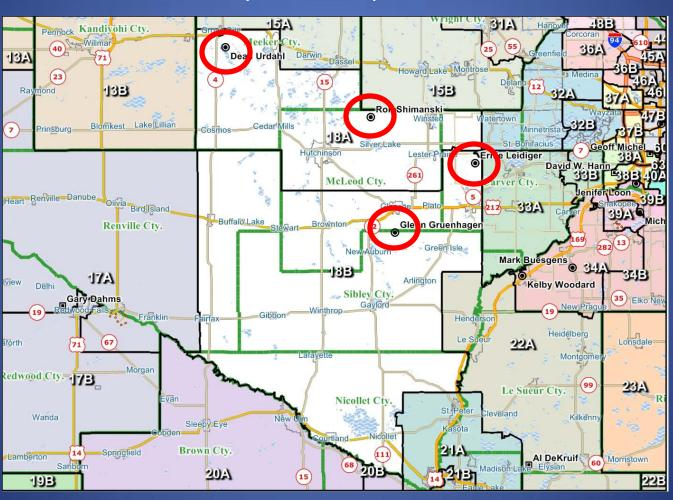
• The Britton Intervenors' house redistricting plan splits 175% more Minneapolis neighborhoods than Plaintiffs' plan.

# Intervenors Go Out Of Their Way To Increase Partisan Pairings.

	Hippert House and Senate Districts	Martin House and Senate Districts	Britton House and Senate Districts
Number of Incumbents Paired	20	48	57
Number of Open Seats	11	26	30
DFL vs. DFL Pairings	4	0	6
GOP vs. GOP Pairings	1	15	16
DFL vs. GOP Pairings	5	8	6

#### Martin House Districts 18A and 18B

Pair 4 Republican Representatives



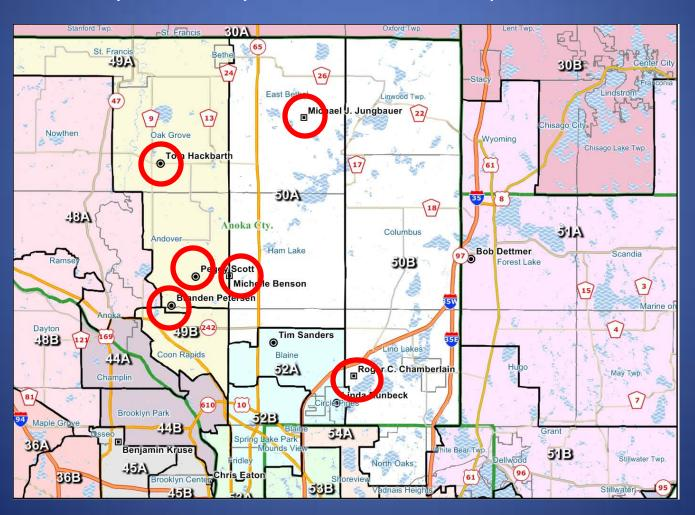
### **Britton House District 33B**

Pairs 2 Female Republican Representatives



## Martin House District 49A and Senate District 50

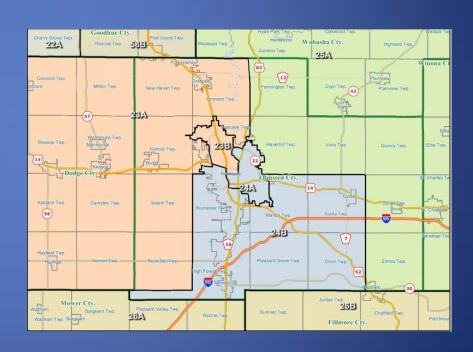
Pair 3 Republican Representatives and 3 Republican Senators



## Plaintiffs' Plan Better Addresses Out-State Cities, Like Rochester

#### **Hippert Rochester Area**

- Plaintiffs' approach to Rochester is logical and simple
- The only counties that Plaintiffs' plan splits in southeastern Minnesota are Olmsted and Winona counties, which must be split for population reasons



 The Hippert plan only splits 2 counties in southeast Minnesota

# Intervenors Create Odd, Inconvenient Districts Around Rochester

#### **Martin Rochester Area**

- The Martin Intervenors create donut districts around Rochester
- This creates numerous oddshaped districts in southeastern Minnesota and splits in Olmsted, Dodge, Goodhue, Winona, Fillmore, and Mower counties

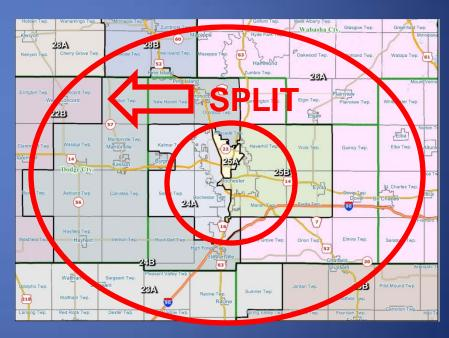


 The Martin Plan splits 6 counties in southeast Minnesota

# Intervenors Create Odd, Inconvenient Districts Around Rochester

#### **Britton Rochester Area**

- The Britton Intervenors also create odd, semi-circle districts around Rochester
- Like the Martin Plan, this
  has adverse consequences
  for southeastern
  Minnesota, including splits
  in Olmsted, Dodge,
  Goodhue, Winona, and
  Fillmore counties



 The Britton Plan splits 5 counties in southeast Minnesota

# Advantages of Plaintiffs' Legislative Redistricting Plan

- Follows the Panel's criteria
- Is objective, logical, and explainable
- Preserves political subdivisions
- Uses rivers and major roads as district borders
- Preserves neighborhoods in the state's larger cities
- Incorporates public input

## Questions